New Jersey Department of Environmental Protection Historic Preservation Office

DDADEDTV DEDADT

PROPER	TY REPORT			Property ID:	542492896	
Property Name:	87 North Main Street			Ownership: Private		
Address:	87 N Main ST		Apartment #:		ZIP: 08512	
PROPERTY LOC	ATION(S):					
County:	Municipality:	Local Place Name:	USGS Quad:	Block:	Lot:	
MIDDLESEX	Cranbury township	Cranbury	Hightstown	28	9	

Property Photo:



Old HSI Number:

NRIS Number:

HABS/HAER Number:

Description:

87 North Main Street is a two-and-a-half-story, three-bay, five-pile wide, frame vernacular residence constructed in 1912. The original building was extended to the rear circa 1990.

The house has an overall front gabled orientation, but cross-gabled bays on the sides create a cross-gabled shape. The roof is sheathed with asphalt shingles and includes a full return cornice on the main elevation that creates a pedimented attic level. Two interior brick chimneys pierce the roof: one at the ridgeline (in the center of the original house) and one on the south side. The exterior of the dwelling is clad in wood clapboard siding on the front elevation and aluminum siding on all other elevations. Fenestration consists of one over-one vinyl-sash windows with louvered, inoperable, replacement shutters. Windows on the first floor are set within molded wood surrounds. The entrance, located in the northeast corner of the building, consists of a one-light, two-panel wood door within a molded wood surround. The first floor is sheltered by a one-story porch with a hipped roof, Doric columns, and wood balusters. Brick stairs lead from the porch down to the grade of the front lawn.

The north elevation has asphalt shingles on the roof and aluminum siding. Two cross-gables are visible on this elevation, with the western cross-gable standing over a two-story bay. Fenestration on the elevation is highly asymmetrical. The wall surface below the cross-gables has two windows each as the only wall openings.

Survey Name: Cranbury CLG Survey 2017 Surveyor: Kristen Herrick Organization: RGA, Inc.

(Primary Contact)

Property ID: 542492896 Page 1

The south elevation is not visible from the public right-of-way. It has the same cladding as the opposite side wall (asphalt shingles on the roof and aluminum walls). A cross-gable over a protruding bay is centered on the elevation, east of the rear attached brick chimney.


Character-defining elements of the dwelling include a cross-gabled roof and a one-story porch with a hipped roof.

History:

The house appears with its original, nearly square footprint, on the 1916 Sanborn Atlas. An octagonal bay is located on the south elevation near the southwest corner, and a one-story porch is indicated on the east and west elevations. By the time of the 1933 Sanborn Atlas, a garage had been added northwest of the house. Historic aerial photographs indicate the house with its original size until 1987. The historic aerial of 2002 is the first that shows the current shape of the house, with its large rear addition.

Setting:

87 North Main Street is sited on a rectangular parcel (Block 28, Lot 9) located on the west side of North Main Street in Cranbury Township, Middlesex County, New Jersey. The dwelling is oriented with its primary elevation facing southeast and is set back approximately 20 feet from North Main Street. A concrete sidewalk spans the east side of the parcel. Trees are planted along the curb between the dwelling and North Main Street. A paved driveway leads west from North Main Street to a one-story frame garage located northwest of the dwelling. The property is lightly wooded. 87 North Main Street is located in a primarily residential neighborhood surrounded by residential properties dating from the mid-nineteenth to the early twentieth centuries.

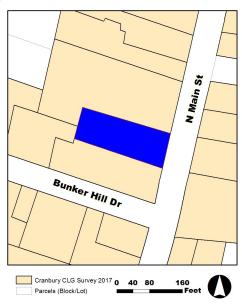


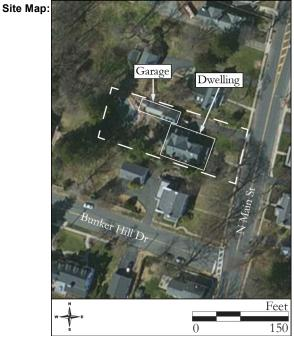
SHPO Opinion: Local Designation: 9/26/1988 Other Designation: Other Designation Date:

☐ Is this Property an identifiable farm or former farm?

Eligibility Worksheet included in present survey?

Location Map:





BIBLIOGRAPHY:

Author:	Title:		Year:	HPO Accession #:	(if applicable)
Walsh, Ruth	National Register of Historic Places Nomination for the Cranbury Historic District, Cranbury Township, Middlesex		1979		
Survey Name:	Cranbury CLG Survey 2017			Property ID:	Page 2
Surveyor:	Kristen Herrick	✓ (Prima)	ary Contact)	542492896	
Organization:	RGA, Inc.				

	County, New Jers	ey					
Heritage Studies	Preserving Historic Cranbury Village 1989		1989				
	valuation and reco	mmends 87 North Main St		ibuting resource to the Cranbury Historic District. RGA as a contributing resource due to its date of construction			
INTENSIVE-LEVEL USE C	ONLY:						
Attachments Included	I: 0	Building	0	Bridge			
	0	Structure	0	Landscape			
	0	Object	0	Industry			
Historic District ?	\checkmark						
District Name:	District Name: Cranbury Historic District						
Status:	Status: Contributing						
Associated Archeolo (known or potentia	• ·	ts? ase describe briefly)					
Conversion Problem?	Conversior 7/25/2017	Note: 33					

Survey Name:	Cranbury CLG Survey 2017		Property ID:	Page 3
Surveyor:	Kristen Herrick	 (Primary Contact) 	542492896	
Organization:	RGA, Inc.			